

# India Meteorological Department (Ministry of Earth Sciences)

#### HOURLY UPDATE ON SEVERE CYCLONIC STORM 'YAAS'

#### **BULLETIN NO. 17**


DATE: 26-05-2021 TIME OF ISSUE: 1330 HRS IST

DATE/TIME (IST) OF	BASED ON 26-05-2021 (1230 HRS IST)	
OBSERVATION	2/1022 011 20 00 2021 (1200 11110 1011)	
LOCATION	THE VERY SEVERE CYCLONIC STORM 'YAAS' (PRONOUNCED AS 'YASS')	
LATITUDE/LONGITUDE	WEAKENED INTO SEVERE CYCLONIC STORM AND LAY CENTRED AT	
	1230 HRS IST OF THE 26 <sup>TH</sup> MAY, 2021 OVER NORTH COASTAL ODISHA	
	NEAR LATITUDE 21.45°N AND LONGITUDE 86.8°E, ABOUT 15 KM WEST-	
	SOUTHWEST OF BALASORE.	
CURRENT INTENSITY	110-120 KMPH GUSTING TO 130 KMPH	
NEAR CENTRE		
PAST MOVEMENT	MOVED NORTH-NORTHWESTWARDS WITH A SPEED OF ABOUT 13 KMPH	
	DURING PAST 06 HOURS.	
FORECAST MOVEMENT	IT IS LIKELY TO MOVE NORTH-NORTHWESTWARDS AND WEAKEN	
AND INTENSITY	GRADUALLY INTO A CYCLONIC STORM DURING NEXT 06 HOURS.	
	ODISHA: LIGHT TO MODERATE RAINFALL AT MOST PLACES WITH HEAVY	
FORECAST RAINFALL	TO VERY HEAVY RAINS AT A FEW PLACES WITH EXTREMELY HEAVY	
	FALLS AT ISOLATED PLACES OVER NORTH INTERIOR ODISHA DURING NEXT 24 HOURS AND HEAVY TO VERY FALLS AT ISOLATED PLACES	
	OVER COASTAL ODISHA DURING NEXT 12 HOURS.	
	WEST BENGAL: LIGHT TO MODERATE RAINFALL AT MOST PLACES WITH	
	HEAVY TO VERY HEAVY RAINFALL AT ISOLATED PLACES OVER	
	MEDINIPUR, JHARGRAM, BANKURA AND HEAVY FALLS AT ISOLATED	
	PLACES OVER SOUTH 24 PARGANAS, PURULIA, NADIA, MURSHIDABAD,	
	EAST BARDHAMAN, HOWRAH, HOOGHLY, KOLKATA, NORTH 24	
	PARGANAS, HALDIA, DARJEELING, KALIMPONG DISTRICTS ON 26 <sup>TH</sup> MAY	
	JHARKHAND: LIGHT TO MODERATE RAINFALL AT MOST PLACES WITH	
	HEAVY TO VERY HEAVY RAINFALL AND EXTREMELY HEAVY FALLS AT	
50050405	ISOLATED PLACES ON 26 <sup>TH</sup> & 27 <sup>TH</sup> MAY.	
FORECAST WIND	WIND SPEED WILL DECREASE GRADUALLY BECOMING 90-100 KMPH GUSTING TO 110 KMPH DURING NEXT 03 HOURS AND 60-70 KMPH	
SPEED (KMPH)	GUSTING TO THE KMPH DURING NEXT 03 HOURS AND 60-70 KMPH   GUSTING TO 80 KMPH DURING SUBSEQUENT 06 HOURS.	
FORECAST STORM	TIDAL WAVES OF HEIGHT 1-2 METERS ABOVE ASTRONOMICAL TIDE ARE	
SURGE	LIKELY TO INUNDATE LOW LYING AREAS OF BALASORE, BHADRAK,	
	MEDINIPUR, SOUTH 24 PARGANAS DISTRICTS DURING NEXT 2-3 HOURS	
	AND DECREASE GRADUALLY THEREAFTER.	

SAT : INSAT-3D IMG IMG\_TIR1\_TEMP 10.8 um 26-05-2021/(0700 to 0726) GMT 26-05-2021/(1230 to 1256) IST

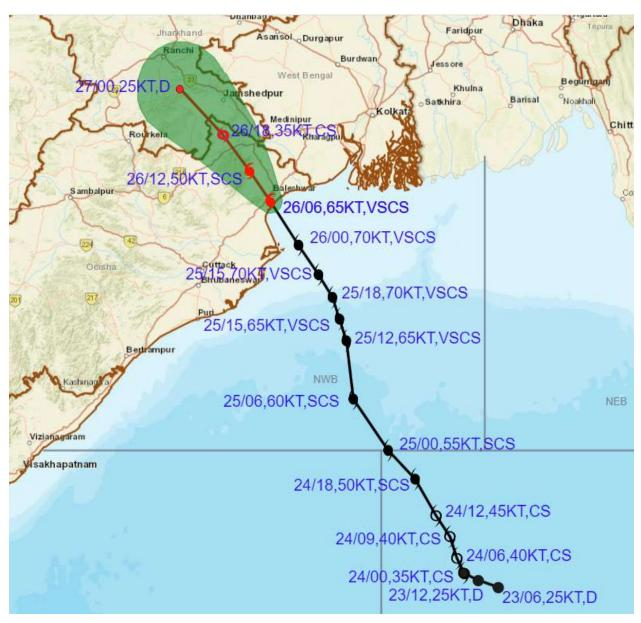


L1C Mercator





# OBSERVED AND FORECAST TRACK ALONGWITH CONE OF UNCERTAINITY OF VERY SEVERE CYCLONIC STORM "YAAS" OVER NORTH COASTAL ODISHA BASED ON 0600 UTC OF 26th MAY, 2021



DATE/TIME IN UTC IST=UTC + 0530

L: LOW PRESSURE AREA

WML: WELL MARKED LOW PRESSURE AREA

D: DEPRESSION (17-27 KT)

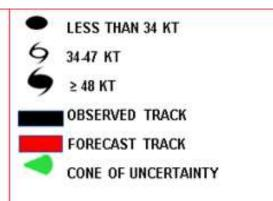
DD: DEEP DEPRESSION (28-33 KT) CS: CYCLONIC STORM (34-47 KT)

SCS: SEVERE CYCLONIC STORM (48-63KT)

VSCS: VERY SEVERE CYCLONIC STORM (64-89 KT)

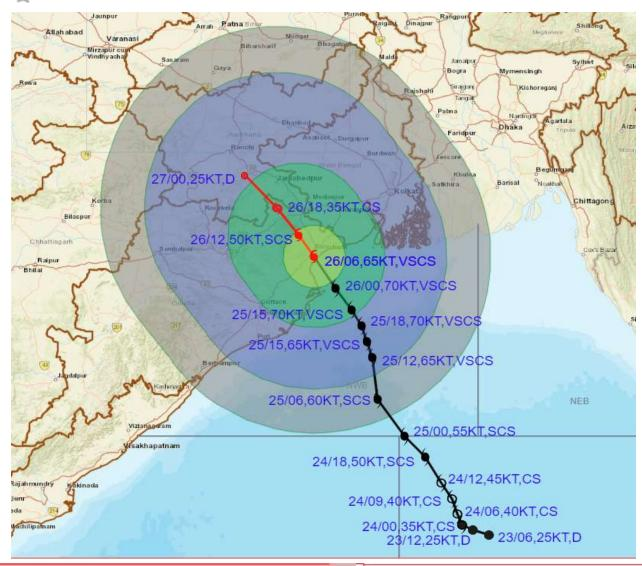
ESCS: EXTREMELY SEVERE CYCLONIC STORM (90-119 KT)

Sucs: SUPER CYCLONIC STORM (2 120 KT)





# OBSERVED AND FORECAST TRACK ALONGWITH QUADRANT WIND DISTRIBUTION OF VERY SEVERE CYCLONIC STORM "YAAS" OVER NORTH COASTAL ODISHA BASED ON 0600 UTC OF 26<sup>th</sup> MAY, 2021



DATE/TIME IN UTC IST=UTC + 0530

L: LOW PRESSURE AREA

WML: WELL MARKED LOW PRESSURE AREA

D: DEPRESSION (17-27 KT)
DD: DEEP DEPRESSION (28-33 KT)

CS: CYCLONIC STORM (34.47 KT) SCS: SEVERE CYCLONIC STORM (48.63KT)

VSCS: VERY SEVERE CYCLONIC STORM (64-89 KT)

ESCS: EXTREMELY SEVERE CYCLONIC STORM (90-119 KT)

SuCS: SUPER CYCLONIC STORM (≥ 120 KT)

LESS THAN 34 KT

6 34-47 KT

≥ 48 KT

OBSERVED TRACK
FORECAST TRACK

CONE OF UNCERTAINTY

AREA OF MAXIMUM SUSTAINED WIND SPEED:

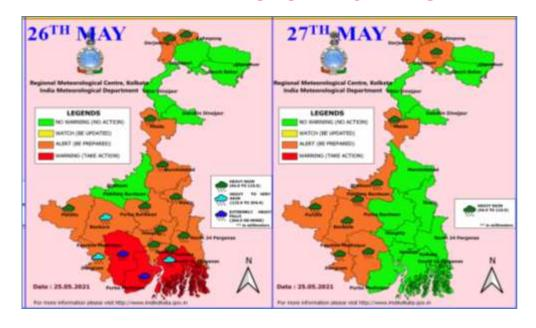
28-33 KT (52-61 KMPH) 34-49 KT (62-91 KMPH)

50-63 KT (92-117 KMPH) ≥ 64 KT (≥118 KMPH)

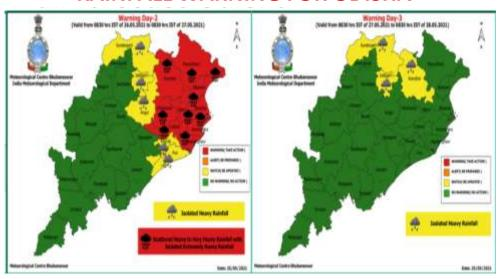
IMPACT OVER THE SEA

MSW (knot/kmph)	Impact	Action
28-33 (52-61)	Very rough seas	Total suspension of fishing operations
34-49 (62-91)	High to very high seas	Total suspension of fishing operations
50-63 (92-117)	Very high seas	Total suspension of fishing operations
≥ 64 (≥118)	Phenomenal	Total suspension of fishing operations

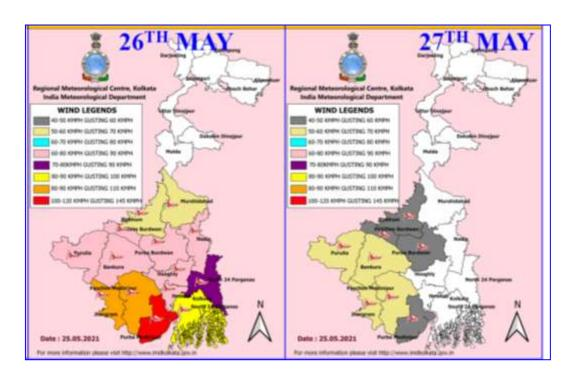
## **RAINFALL WARNING FOR WEST BENGAL**



## **RAINFALL WARNING FOR ODISHA**



### WIND WARNING FOR WEST BENGAL



## WIND WARNING FOR ODISHA

